



KOZHIKODE Hospitality at its Finest

Explore the must-visit tourist places in Kozhikode District

66

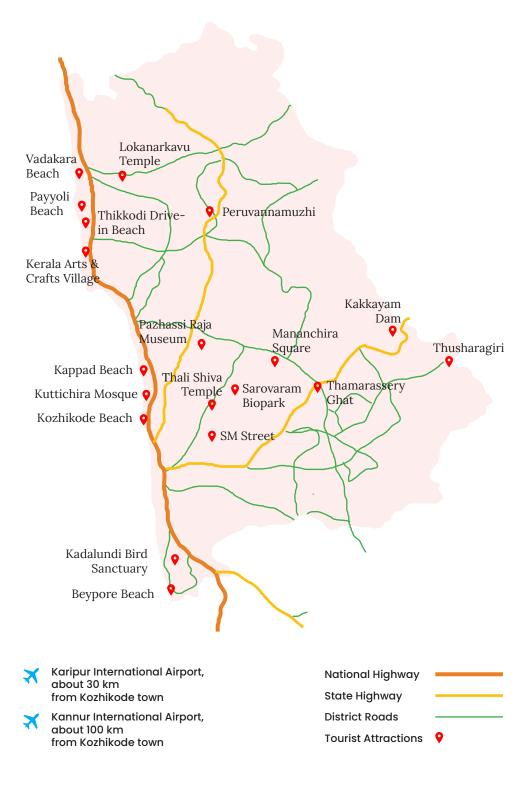
A city that has served as the major centre for spice trade amongst Europe, China and the Arab world, and has witnessed many freedom struggles



The warmth of Kozhikode is a reflection of its people & a vibrant culture

S ay Kozhikode, and it is Malabar cuisine, beaches and a vibrant nightlife that the city brings to mind. The beautiful sunsets and the aroma of flavourful local delicacies have attracted people from every part of the world to this city which is rich in heritage and culture, and yet has welcomed the modern times with great enthusiasm. A walk along the beautiful shores of Kozhikode beach offers serenity as well as an infectious energy. This city served as the major centre of spice trade for Europe, China and the Arab world, and has witnessed the many stages of our freedom struggle. The place, prominently known as Malabar, is renowned for its rich tradition, ethnic values and cultural wealth inherited by its people. One of the eminent characteristics of the place is the hospitality of the natives, a distinct feature which is sure to leave every visitor spellbound. The district is also famous for its architectural marvels marking the reign of ancient rulers, and making the place rich in heritage artefacts.

TOURIST MAP OF KOZHIKODE



Kadalundi Bird Sanctuary

Martin Print Party

Kozhikode Beach

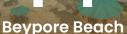
B



07 Thamarassery Ghat

09 Mananchira Square

Sarovaram Biopark





Lokanarkavu Temple





ti sta i na s

Pazhassi Raja Museum



Kakkayam Dam





Thikkodi Drive-in beach

Kozhikode | 1 |

KADALUNDI BIRD SANCTUARY

66

The array of activities at Kadalundi bird sanctuary makes it a popular tourist attraction



Nestling beauty amidst the alluring isles & vast mangroves

Located across a cluster of islands in the Arabian Sea, the Kadalundi bird sanctuary is a stunning haven for feathered friends of the region and other migratory birds. The sanctuary runs into the Kadalundi river, after which it is named. The river, originating in the Western Ghats, flows through Silent Valley, meanders through the small hills of Kadalundi, and proffers one of the most fascinating experiences for Nature lovers.

This enchanting paradise that serves as a natural habitat for over 60 avian species draws visitors from all over the world. A variety of species, including seagulls, terns and greenshanks and turnstones come flocking to the islands from November to April, which is the ideal viewing time. A variety of water sports, boat tours, and island tours to discover the beauty of Kadalundi is sure to make your visit an unforgettable experience.



Connectivity

Kozhikode Railway Station, about 17.7 km
Karipur International Airport, about 20.1 km
KSRTC Bus Terminal, Kozhikode, about 19.6 km
+91 495 2471250 +91 85476 02825
09:00 am to 04:00 pm



KOZHIKODE BEACH

The golden sunset, the local delicacies, the selfie spots and murals along the beach are the highlights of the Kozhikode beach



The haven of every sunset lover also comes with the friendly squeaking of dolphins

Who would not love a stroll along one of the most charming beaches beholding a splendid sunset with an evening breeze rich in the authentic flavours of Malabar and a history so grand? Kozhikode beach, with a scenic view of the shore lined with shacks of delicious seafood, is a favourite spot for beach lovers. Dolphins' Point is a preferred spot for a special welcome by the dolphins while the majestic lighthouse and the two ancient piers stretching into the sea offer a spectacular view.

The century-old Lion's Park, a pleasant picnic spot, and the nearby marine water aquarium are popular among children, who are curious and eager to relish the frolic of creatures from sea. What makes the place all the more alluring is the aroma of cooked mussels from the shacks, and the happy chatter of people out to spend a beautiful evening together.



Connectivity

 Kozhikode Railway Station, about 2.7 km
Karipur International Airport, about 28.8 km
KSRTC Bus Terminal, Kozhikode, about 2.5 km
+91 495 2720012

Kozhikode | 5 🕨

KAPPAD BEACH

Kappad beach is of great significance in the history of Kerala. The place was known as the spice centre of the state in the medieval period





Portuguese explorer Vasco Da Gama's Kerala connection begins here

Life changed forever for the inhabitants of the region after Vasco da Gama set foot onto Malabar's shores. With such a history, Kappad beach today remains one of the most blissful spots among the tourist destinations of Kerala. Kappad beach, or Kappakadavu in local parlance, makes for a relaxed getaway amidst golden sands and the soothing sounds of the sea. The site was discovered by foreigners over 500 years ago in 1498, when 170 men, led by Da Gama, disembarked there.

stands A stone monument prominently on the sands commemorating this historical 'landing'. In present day Kappad, nearby shacks offer an excellent variety of local delicacies. The major attraction of the beach also includes an 800-year-old temple. Most visitors choose to reach Kappad through the backwaters, which provide a glimpse of the fishing hamlets.



Connectivity

Kozhikode Railway Station, about 18.8 km
Karipur International Airport, about 41.4 km
KSRTC Bus Terminal, Kozhikode, about 18.8 km
+91 495 2720012

THAMARASSERY GHAT

50

66

1

admin.tmm

Yearly, thousands of tourists pass this ghat to experience the beauty of nature in its grandeur. A ride through the mist-covered Thamarassery pass is an unforgettable experience

\$


International Contraction of the International Contractional Contr



A passage to heaven offering breathtaking sights and unending memories

This magnificent mountain range, connecting the districts of Kozhikode and Wayanad, stands within the Western Ghats parallel to the western coast of the Indian peninsula, at about 2,625 ft above ground level. The hill highway has nine hairpin bends, each opening to a new vista of breathtaking sights. The mountain pass or 'churam' extends to about 14 km to Lakkidi Viewpoint, where it ends, and with each curve, the emerald valley below beckons. The zig-zagging roads leading all the way up the lush green hills are often enfolded in heavenly mist which makes the trip a once-ina-lifetime experience.

Lakkidi, located right after the viewpoint, is a small town where the pass ends and Wayanad district begins. The route offers an impressive option of resorts and homestays for visitors.



Connectivity

Kozhikode Railway Station, about 29.9 km
Karipur International Airport, about 38.9 km
KSRTC Bus Terminal, Kozhikode, about 28.7 km
+91 495 2720012

MANANCHIRA SQUARE

Dispandent printingen

66

Mananchira Park and the surrounding areas provide a glimpse of architectural elegance and the rich cultural values of the Kozhikode city





Legacy stands preserved at this hub in the city

As a reminder of ancient times, Mananchira Square stands at the heart of Kozhikode city, symbolizing the architectonic culture of the late rulers who created the splendid monument around the artificiallymade pond of Mananchira. The huge rectangular pond built by the Zamorin, Mana Vikrama, around the 14th century, is now a popular recreational spot.

The area around the tank has been converted into a park, meticulously landscaped with lawns and evergreen trees to blend in with its old-world charm. The arch at the entrance, flanked by Tipu Sultan's cannons, the fascinating sculptures and the ancient buildings built in the traditional architectural style of Kerala show the rich heritage of the Zamorin rule. The square showcases cultural arts and music; and has an open-air theatre as well as a musical fountain.



Connectivity

Kozhikode Railway Station, about 1.1 km
Karipur International Airport, about 29.0 km
KSRTC Bus Terminal, Kozhikode, about 1.3 km
+91 495 2720012
02:30 pm to 08:00 pm

SAROVARAM BIOPARK

The eco-friendly theme of the park showcases seven mangrove species, 34 bird species and 29 associated species making it a must-visit destination for nature lovers



Wetlands, mangrove forests make this a true haven of diverse flora and fauna

Sarovaram Biopark is an ecofriendly initiative undertaken by the government to conserve a 200-acre eco-system consisting of wetlands mangrove forests. Situated and adjacent to Canoly Canal, the Biopark is a well-protected bio-reserve that offers a canal walkway, floating rafts and a board walk as well as boating facilities to keep the visitors entertained.


Besides the surreal beauty of rich biodiversity, fascinating creatures of Nature can be observed in the otter park, butterfly park, bird sanctuary and the aquarium.

A musical fountain, a children's park and an amphitheatre add to the charm of the park, making it a favourite spot for adults and children alike. The ecofriendly theme of the park showcases seven mangrove species, 34 bird species and 29 associated species.



Connectivity

 Kozhikode Railway Station, about 3.8 km
Karipur International Airport, about 28.5 km
KSRTC Bus Terminal, Kozhikode, about 1.9 km
+91 495 2720012
09:00 am to 08:00 pm



BEYPORE BEACH



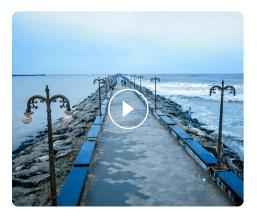
Indulge in Ayurvedic healing amidst the gentle waves and sun-kissed shore of Beypore



Be a spectator to the glorious sunset beyond the waves

Beypore beach is Kozhikode at its most charming. The trade and maritime map of ancient Kerala notes Beypore as one of its important gateways, through which the Arabian merchants, Chinese travellers and later Europeans gained access to Kerala and explored more of Malabar.

Here tranquility unfolds as coconut trees sway tenderly in the cool breeze. The beach is also renowned for its authentic Ayurvedic massage centres and various adventure water-sports activities. It is the perfect destination for an escape from the hurly-burly of modern life, where simply strolling along the golden shoreline makes you relaxed and warm. The beach is also known for its age-old dhow industry, famously called 'Urus'. Speckled with silhouettes of such architectural marvels and a promenade leading 2 km into the sea, this place offers a glorious seaside experience.



Connectivity

 Ferok Railway Station, about 5.6 km
Karipur International Airport, about 20.8 km
KSRTC Bus Terminal, Kozhikode, about 12.6 km
+91 495 2720012

VADAKARA BEACH

66

Vadakara Sandbanks Beach is formed at the confluence of Kottakal river and the Arabian Sea. It is one of the most preferred picnic spots



A well-maintained children's park and a garden add to beauty of the beach

One of the finest estuaries of Kerala, Vadakara beach is known for its breath-taking scenery and wellmaintained children's park, making it a popular picnic spot for many. Popularly known as Sandbanks Beach, it is located where the Kottakal river meets the Arabian Sea, and offers an astonishing sunset view to visitors.

The beach is located at the outskirts of the city, making it an ideal place for families to spend the evenings without the bustle of noisy crowds. One can spend quality time walking across the gently sloping strip of land or watch the lapping waves. Thanks to the vast stretch of the beach, visiting groups of tourists remain scattered, offering everyone enough privacy for a nice evening out. Vadakara is famous for being the birth place of Thacholi Othenan, the legendary hero of the Vadakkanpattu [the Northern Ballads of Kerala].



Connectivity


 Vadakara Railway Station, about 4.6 km
Karipur International Airport, about 75.5 km
KSRTC Bus Terminal, Kozhikode, about 52.7 km
+91 495 2720012

LOKANARKAVU TEMPLE



Lokanarkavu finds mention in Vadakkanpattu or songs/ballads of Northern Malabar from the medieval period





Divine energy, traditional architecture and a slice of history converge here

Built 1,500 years ago by the Aryan Vaishya Brahmins, Lokanarkavu temple is the epitome of heritage. The traditional Kerala architectural design transports visitors to another era. Goddess Durga, the presiding deity, is worshipped here. The place finds mention in Vadakkanpattu or songs/ballads of Northern Malabar from the medieval period.

The ballads convey stories of legendary heroes like Thacholli Othenan, who regularly worshipped the deity of Lokanarkavu temple. The temple is famous for its annual festivals. The first is Mandala Vilakku Utsavam or Lokanarkavu Utsavam which lasts for 41 days. The key feature of this festival is the traditional folk dance. thacholikali. The second festival is called pooram which takes place between March and April, and lasts for eight days. Poorakkali, a ritual art form, is a sight to behold.



Connectivity

 Yadakara Railway Station, about 4.6 km
Karipur International Airport, about 74.7 km
KSRTC Bus Terminal, Kozhikode, about 51.9 km
+91 496 2527444 +91 87142 66520
05:00 am to 11:00 am & 05:00 pm to 08:00 pm



KUTTICHIRA MOSQUE

44

A testament to religious harmony, the Mishkal Masjid at Kuttichira is one of the oldest mosques in Kozhikode district



Mishkal Masjid has an important place in the history of the region

To the west of Kozhikode district stands the Kuttichira mosque in all its grandeur. The mosque, built 650 years ago by Nakhuda Mishka in the traditional Kerala architectural style, is a contrast to the modern style of present-day mosques. This fourstorey building has 47 doors and 27 carved pillars; the ground floor has a prayer hall which can accommodate 600 people at a time. The minbar, made of timber, has Arabic inscriptions on them; while the Italian marble and coffered ceiling add to the beauty.

History records an instance of arson in the mosque, executed by the Portuguese. However, the mosque is a testament to the harmony that existed among various religions. The Zamorins helped rebuild the mosque after the incident as a gesture of gratitude to the Muslim koyas who bravely stood up to protect their fellow Hindu brothers during the war.



Connectivity

Kozhikode Railway Station, about 1.2 km
Karipur International Airport, about 27.0 km
KSRTC Bus Terminal, Kozhikode, about 2.5 km

SARGAALAYA KERALA ARTS & CRAFTS VILLAGE

If you are interested in fine arts and craft or looking forward to experiencing exotic craftsmanship, then you should not miss this gem of a place

WALL CERT -





Experience the supreme craftsmanship of Kerala's finest artisans

Spread across 20 acres of picturesque land in Iringal, the arts and crafts village is a place where the finest products are born out of the skilled hands of Kerala's artisans. If you are interested in fine arts and crafts or looking forward to experiencing the exotic craftsmanship this area is famous for, then you should not miss this gem of a place.

Set up on the shores of Moorad river, it adds to the beauty of the place. Here, you can even participate in a session of craft making of your choice or even sign up for classes. Masterpieces made by native artisans, available for sale, make for good souvenirs. Materials used for each craft vary, from natural substances to alloys. Banana leaf, bamboo, coconut shells and husk are a few commonly used materials. Classical and folk art forms are also performed here. There is also the option of boating across the Moorad river.



Connectivity

Vadakara Railway Station, about 5.8 km
Karipur International Airport, about 66.7 km
KSRTC Bus Terminal, Kozhikode, about 43.9 km
+91 496 2606015 +9194463 04222
Tuesday to Sunday: about 200 pm



PAZHASSI RAJA ARCHAEOLOGICAL MUSEUM

66

The museum has a valuable collection of weapons, ancient coins, pottery, antique bronzes and models of temples, even a stone sculpture dating back to the 7th century



Walk through the 200-year-old building & witness the rich history of Kerala

A trip to Kozhikode is incomplete without visiting the Pazhassi Raja Archaeological Museum, a gateway to the history of Kerala. The museum is located on East Hill Calicut, 10 km from the city bus stop and railway station. A small walk uphill takes you to a 200-year-old beautiful traditional building.

The museum has a valuable collection of weapons, ancient coins, pottery, antique bronzes and models of temples, even a stone sculpture dating back to the 7th century. The mural paintings on display offer insight into the techniques and tools of the time. Some of the artefacts are directly linked to the legendary ruler Kerala Varma Pazhassi Raja. Make sure you visit the adjacent art museum too, which has some of the original paintings by Raja Ravi Varma and his uncle Raja Raja Varma, two of the most renowned artists from Kerala.



Connectivity

 Kozhikode Railway Station, about 5.8 km
Karipur International Airport, about 30.6 km
KSRTC Bus Terminal, Kozhikode, about 5.6 km
+91 495 2384382
Tuesday to Sunday: 09:00 am to 04:30 pm

KAKKAYAM DAM

66

A PROPERTY

The dam and its surroundings offer natural spots for trekking and rock climbing. This place is treasured by adventurers and nature lovers alike



With boat rides & treks, the reservoir offers it all for a blissful experience

Situated on the outskirts of the Western Ghats, Kakkayam dam is home to a diverse array of flora and fauna. The dam, built on the Kuttiyadi river, has created the Kuttiyadi reservoir. The area around the dam offers natural spots for trekking and rock climbing. This place is treasured by adventurers and Nature lovers alike. Every visitor to Kakkayam dam is bound to feel refreshed by the sense of calm that prevails there.

Families find this place the perfect spot for a picnic as it gives children an opportunity to experience Mother Nature in all her charm. Boat riding is a must if you want to explore the hidden beauty of the place. The ride will give you an exclusive view of the dam with its waterfalls and the dense forests. When the dam is enveloped by mist, the sight leaves onlookers spellbound. Put it on your list of mustvisits for a refreshing experience.



Connectivity

Kozhikode Railway Station, about 64.1 km
Karipur International Airport, about 76.0 km
KSRTC Bus Terminal, Kozhikode, about 63.0 km
08:00 am to 04:00 pm

THUSHARAGIRI



The place gets its name from the snowy veil covering the mountains which is formed from the drizzle of the gushing water that cascades downhill



Adventurers test their mettle at this mist-capped waterfalls

The waterfalls of Thusharagiri are located among the dense forests of the Western Ghats. The area is sure to awaken all your senses and captivate you with its mystical, mistcovered beauty. The place is located 50 km from Kozhikode and the forests stretch out to Vythiri in Wayanad. The place gets its name from the powdery veil covering the mountains which is formed from the drizzle of the gushing water that cascades downhill.

It comprises three waterfalls – Erattumukku, Mazhavil chattam and Thenpara – the last-mentioned being the highest waterfall amongst them. Reaching the first two waterfalls is relatively easy but to reach Thenpara waterfall, one should travel deep into the lush woods and follow the course of an upstream hike. This is not for the faint-hearted, a reason why adventurers hold this place close to their hearts.



Connectivity

Kozhikode Railway Station, about 51.1 km
Karipur International Airport, about 53.1 km
KSRTC Bus Terminal, Kozhikode, about 49.9 km
+91 85476 02818
08:30 am to 04:30 pm



THALI SHIVA TEMPLE

· · · · · ·

🛓 ഓം നമശ്ശിവായ 🚆

{ozhikode | 30 |

Every year, thousands of devotees flock to witness the festival of Mahashivaratri at this temple built in the 14th century



Heritage, splendour and spirituality meet at this ancient Shiva temple

Thali Shiva temple is the oldest temple in Kerala which dates back to the 12th century. Every year thousands of devotees flock to witness the festival of Mahashivaratri, which is celebrated during the Malayalam month of Kumbham [Feb.-March].

The temple was built by the Zamorin, Swamy Thirumulapad. The building is designed in the traditional architectural style of Kerala. Intricate carvings on the wooden roof, the chariot design on the walls of the sanctum sanctorum paired with brass designs, and the murals throughout the walls of the entire temple form the grand features of the temple. The towers of intricate designs and carvings at the entrance add to the glory of the temple. The main deity worshipped here is Lord Shiva. Between the month of October and November, the annual assembly of scholars, named Revathi Pattathanam is conducted here.



Connectivity

Kozhikode Railway Station, about 1.1 km
Karipur International Airport, about 28.7 km
KSRTC Bus Terminal, Kozhikode, about 1.8 km
+91 495 2703610 +91 99474 15967
O4:30 am to 11:30 am & O5:00 pm to 08:30 pm



THIKKODI DRIVE-IN BEACH

The fun of cruising parallel to the shoreline is definitely worth it for those young at heart. Coconut trees alongside the beach and the setting rays of the sun add to the charm of the place Thikkodi beach offers the unique sight of black sand against the rippling waves

Experience an off-road adventure on the sands of this drive-in beach

Not all beaches let you drive all the way up to its shoreline. The fun of cruising parallel to the shoreline is definitely worth it for those who are young at heart. The black soil on this beach is firm in texture, and makes it safe to take your vehicle all the way close to the docile waves. Relatively unexplored in Kozhikode, the place is a popular hangout mostly among youngsters enjoying the beach on their four wheelers and with their friends. Coconut trees alongside the beach and the setting rays of the sun add to the charm of the place. Enjoy the beautiful sunset or a night drive along the moonlit beach to feel your stress flit away.






Connectivity

- Kozhikode Railway Station, about 37.3 km
- Karipur International Airport, about 59.9 km
- KSRTC Bus Terminal, Kozhikode, about 37.1 km
 - +91 495 2720012

Thikkodi Drive-in Beach

hikode | 34



BOOK YOUR STAY

Homestays

Hotels

J.

Resorts

Jhn

Jh

Serviced Villas

EXPLORE TOUR PACKAGES

Tour Operators

EXPLORE OTHER E-BROCHURES

Find More



Soak in the Festive Glory



Fort Kochi



A Chronicle of Kerala's Cultural Richness



Kerala, Hotspot of Adventures



www.keralatourism.org

Department of Tourism, Government of Kerala, Park View, Thiruvananthapuram, Kerala, India - 695 033

L +91 471 2321132

🖶 +91 471 2322279 🛛 🔀 info@keralatourism.org

Toll-free No: 1-800-425-4747 (within India only)

